### **Intersection Vehicle Traffic Count Data**



Major Road:CLOVERDALE AVEMinor Road:SAVANNAH AVEMunicipality:District of Saanich

File Name: Cloverdale Ave and Savannah Ave - March 2024

 Location #:
 TIN000734

 Count ID:
 2024010

 Date:
 March 5, 2024

Day-of-week: Tuesday

Intersection Type: 3-leg
Signalized: No

Weather: Partly Cloudy, 5°

Vehicle Classification: Car, Trucks, Pedestrian, Bikes

Time of Day	Start	End	Duration
AM	7:30	9:30	2:00
MD	1	-	-
PM	14:00	18:00	4:00
Total	7:30	18:00	6:00

#### **Notes**

Construction on Quadra St south of Cloverdale Ave and Cook St from November 2023-June 2024. Reduction in lanes, both directions.

### **Comments**

Tue Mar 5, 2024

Full Length (7:30 AM-9:30 AM, 2 PM-6 PM) All Classes (Motorcycles, Lights, Single-Unit Trucks, Articulated Trucks, Buses, Pedestrians, Bicycles on Road, Bicycles on Crosswalk)

All Movements

ID: 1165143, Location: 48.454313, -123.362489,

Site Code: TIN000734



# **McElhanney**

Provided by: McElhanney Kamloops 970 McMaster Way, 310, Kamloops, BC, V2C 6K2, CA

Leg		Cloverda	ale Ave				Cloverda	le Ave				Sidewalk		Savanna	h Ave				
Direction	n	Eastbou	nd				Westbou					Northbou	nd	Southbou	und				
Time		L	T	U	App	Ped*	Т	R		App	Ped*	App	Ped*	L	R		App	Ped*	
	2024-03-05 7:30AM	1	54	0	55	0		0	0	45	0	0	3		0		5	3	105
	7:45AM	4	76	0	80	0	83	1	0	84	0	0	4	4	7	0	11	2	175
	Hourly Total	5	130	0	135	0	128	1	0	129	0	0	7	9	7	0	16	5	280
	8:00AM	2	84	0	86	0	73	0	0	73	0	0	3	6	7	0	13	1	172
	8:15AM	0	85	0	85	1	74	4	0	78	0	0	3	8	8	0	16	0	179
	8:30AM	3	92	1	96	0	75	1	0	76	4	0	11	6	17	0	23	2	195
	8:45AM	0	89	0	89	0	65	3	0	68	0	0	2	13	16	0	29	2	186
	Hourly Total	5	350	1	356	1	287	8	0	295	4	0	19	33	48	0	81	5	732
	9:00AM	2	64	0	66	0	63	2	0	65	0	0	1	0	9	0	9	2	140
	9:15AM	1	77	0	78	0	55	3	0	58	0	0	1	3	7	0	10	4	146
	Hourly Total	3	141	0	144	0	118	5	0	123	0	0	2	3	16	0	19	6	286
	2:00PM	4	97	0	101	0	69	6	0	75	0	0	7	2	10	0	12	1	188
	2:15PM	3	67	0	70	0	73	1	0	74	0	0	5	4	6	0	10	0	154
	2:30PM	1	100	0	101	0	75	6	0	81	0	0	7	6	4	0	10	2	192
	2:45PM	4	93	0	97	1	71	5	0	76	0	0	4	3	5	0	8	3	181
	Hourly Total	12	357	0	369	1	288	18	0	306	0	0	23	15	25	0	40	6	715
	3:00PM	4	112	0	116	0	69	3	0	72	0	0	3	5	4	0	9	2	197
	3:15PM	2	107	0	109	0	73	4	0	77	0	0	1	4	2	0	6	4	192
	3:30PM	4	108	0	112	0	86	3	0	89	0	0	1	1	5	0	6	1	207
	3:45PM	5	123	0	128	0		0	0	73	0	0	6	4	16	0	20	0	221
	Hourly Total	15	450	0	465	0		10	0	311	0	0	11	14	27	0	41	7	817
	4:00PM	2	113	0	115	2	64	5	0	69	0	0	3		14	0	17	3	201
	4:15PM	6	116	0	122	0		3	0	63	1	0	1	4	6	0	10	2	195
	4:30PM	5	140	0	145	0		9	0	78	0	0	3		10	0	17	2	240
	4:45PM	3	128	0	131	1	48	6	0	54	0	0	1	3	11	0	14	4	199
	Hourly Total	16	497	0	513	3		23	0	264	1	0	8		41	0	58	11	835
	5:00PM	5	126	0	131	0		23	0	50	0	0	5		12	0	16	3	197
	5:00PM 5:15PM	6	111	0	117	0	62	7	0	69	0	0	3		3	0	6	2	197
		3	98		101	0	47		0	51	0	0	3		3	0	7	1	159
	5:30PM 5:45PM		85	0	86	0	55	4									12		159
		1		0				5	0	60	0	0	1	2	10	0		1	
	Hourly Total	15	420	0	435	0	212	18	0	230	0	0	12	13	28	0	41	7	706
	Total	71	2345	1	2417	5	1575	83	0	1658	5	0	82	104	192	0	296	47	4371
	% Approach	2.9%	97.0%	0%	-	-	95.0%	5.0%		-	-	-	-	35.1%	64.9%		-	-	-
	% Total	1.6%	53.6%	0%	55.3%	-	36.0%	1.9%	0%	37.9%	-	0%	-	2.4%	4.4%	0%	6.8%	-	-
	Motorcycles	0	3	0	3	-	0	1	0	1	-	0	-	0	0	0	0	-	4
	% Motorcycles	0%	0.1%	0%	0.1%	-	0%	1.2%	0%	0.1%	-	-	-	0%		0%	0%	-	0.1%
	Lights	69	2292	1	2362	-	1535	71	0	1606	-	0	-	90	189	0	279	-	4247
	% Lights	97.2%		100%	97.7%	-	97.5%	85.5%	0%	96.9%	-	-	-	86.5%	98.4%	0%	94.3%	-	97.2%
	Single-Unit Trucks	2	34	0	36	-	18	1	0	19	-	0	-	0	2	0	2	-	57
9	% Single-Unit Trucks	2.8%	1.4%	0%	1.5%	-	1.1%	1.2%	0%	1.1%	-	-	-	0%	1.0%	0%	0.7%	-	1.3%
	Articulated Trucks	0	2	0	2	-	5	0	0	5	-	0	-	0	0	0	0	-	7
•	% Articulated Trucks	0%	0.1%	0%	0.1%	-	0.3%	0%	0%	0.3%	-	-	-	0%	0%	0%	0%	-	0.2%
	Buses	0	6	0	6	-	4	0	0	4	-	0	-	1	0	0	1	-	11
	% Buses	0%	0.3%	0%	0.2%	-	0.3%	0%	0%	0.2%	-	-	-	1.0%	0%	0%	0.3%	-	0.3%
	Bicycles on Road	0	8	0	8	-	13	10	0	23	-	0	-	13	1	0	14	-	45
	% Bicycles on Road	0%	0.3%	0%	0.3%	-	0.8%	12.0%	0%	1.4%	-	-	-	12.5%	0.5%	0%	4.7%	-	1.0%
	Pedestrians	-	-	-	-	4	-	-	-	-	5	-	82	-	-	-	-	45	
	% Pedestrians	-	-	-	-	80.0%	-	-	-	-	100%	-	100%	-	-	-	-	95.7%	-
В	icycles on Crosswalk	-	-	-	-	1	-	-	-	-	0	-	0	-	-	-	-	2	
	icycles on Crosswalk	-	-	-	-	20.0%	-	-	-	-	0%	-	0%	-	-	-	-	4.3%	-
	,												0					,_,,	

\*Pedestrians and Bicycles on Crosswalk. L: Left, R: Right, T: Thru, U: U-Turn

Tue Mar 5, 2024

Full Length (7:30 AM-9:30 AM, 2 PM-6 PM) All Classes (Motorcycles, Lights, Single-Unit Trucks, Articulated Trucks, Buses, Pedestrians, Bicycles on Road, Bicycles on Crosswalk) All Movements

ID: 1165143, Location: 48.454313, -123.362489,

m

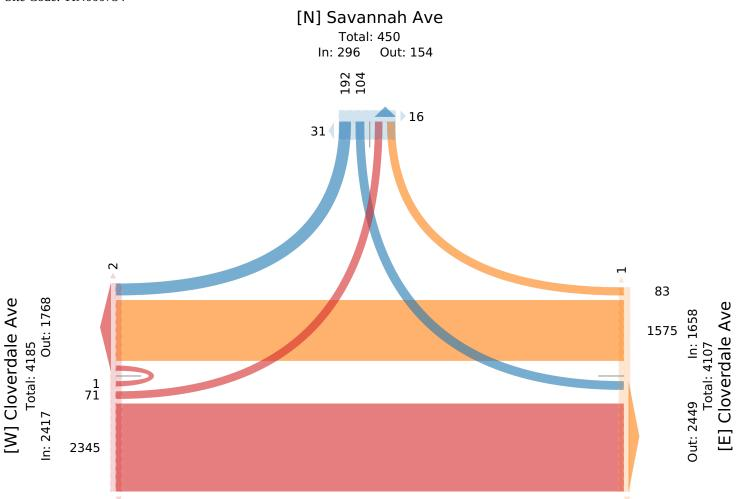
Site Code: TIN000734




## McElhanney

Provided by: McElhanney Kamloops 970 McMaster Way, 310, Kamloops, BC, V2C 6K2, CA

4





[S] Sidewalk Only

Tue Mar 5, 2024 AM Peak (8 AM - 9 AM) All Classes (Motorcycles, Lights, Single-Unit Trucks, Articulated Trucks, Buses, Pedestrians, Bicycles on Road, Bicycles on Crosswalk) All Movements

## McElhanney

Provided by: McElhanney Kamloops 970 McMaster Way, 310, Kamloops, BC, V2C 6K2, CA

ID: 1165143, Location: 48.454313, -123.362489,

Site Code: TIN000734

Leg	Cloverd					Cloverda					Sidewalk	,	Savanna					
Direction	Eastbou	nd				Westbou	nd				Northbou	nd	Southbo	und				
Time	L	T	U	App	Ped*	Т	R	U	App	Ped*	App	Ped*	L	R	U	App	Ped*	Int
2024-03-05 8:00AM	2	84	0	86	0	73	0	0	73	0	0	3	6	7	0	13	1	172
8:15AM	0	85	0	85	1	74	4	0	78	0	0	3	8	8	0	16	0	179
8:30AM	3	92	1	96	0	75	1	0	76	4	0	11	6	17	0	23	2	195
8:45AM	0	89	0	89	0	65	3	0	68	0	0	2	13	16	0	29	2	186
Total	1 5	350	1	356	1	287	8	0	295	4	0	19	33	48	0	81	5	732
% Approach	1.4%	98.3%	0.3%	-	-	97.3%	2.7%	0%	-	-	-	-	40.7%	59.3%	0%	_	-	
% Total	0.7%	47.8%	0.1%	48.6%	-	39.2%	1.1%	0%	40.3%	-	0%	-	4.5%	6.6%	0%	11.1%	-	
PHF	0.417	0.951	0.250	0.927	-	0.959	0.500	-	0.954	-	-	-	0.604	0.706	-	0.688	-	0.932
Motorcycles	0	0	0	0	-	0	0	0	0	-	0	-	0	0	0	0	-	0
% Motorcycles	0%	0%	0%	0%	-	0%	0%	0%	0%	-	-	-	0%	0%	0%	0%	-	0%
Lights	4	336	1	341	-	281	6	0	287	-	0	-	28	48	0	76	-	704
% Lights	80.0%	96.0%	100%	95.8%	-	97.9%	75.0%	0%	97.3%	-	-	-	84.8%	100%	0%	93.8%	-	96.2%
Single-Unit Trucks	1	10	0	11	-	2	0	0	2	-	0	-	0	0	0	0	-	13
% Single-Unit Trucks	20.0%	2.9%	0%	3.1%	-	0.7%	0%	0%	0.7%	-	-	-	0%	0%	0%	0%	-	1.8%
Articulated Trucks	0	2	0	2	-	1	0	0	1	-	0	-	0	0	0	0	-	3
% Articulated Trucks	0%	0.6%	0%	0.6%	-	0.3%	0%	0%	0.3%	-	-	-	0%	0%	0%	0%	-	0.4%
Buses	0	2	0	2	-	0	0	0	0	-	0	-	1	0	0	1	-	3
% Buses	0%	0.6%	0%	0.6%	-	0%	0%	0%	0%	-	_	-	3.0%	0%	0%	1.2%	-	0.4%
Bicycles on Road	0	0	0	0	-	3	2	0	5	-	0	-	4	0	0	4	-	9
% Bicycles on Road	0%	0%	0%	0%	-	1.0%	25.0%	0%	1.7%	-	-	-	12.1%	0%	0%	4.9%	-	1.2%
Pedestrians	-	-	-	-	1	-	-	-	-	4	-	19	-	-	-	-	5	
% Pedestrians	-	-	-	-	100%	-	-	-	-	100%	-	100%	-	-	-	-	100%	
Bicycles on Crosswalk	-	-	-	-	0	-	-	-	-	0	-	0	-	-	-	-	0	
% Bicycles on Crosswalk	-	-	-	-	0%	-	-	-	-	0%	-	0%	-	-	-	-	0%	

<sup>\*</sup>Pedestrians and Bicycles on Crosswalk. L: Left, R: Right, T: Thru, U: U-Turn

Tue Mar 5, 2024 AM Peak (8 AM - 9 AM)

All Classes (Motorcycles, Lights, Single-Unit Trucks, Articulated Trucks, Buses, Pedestrians, Bicycles on Road, Bicycles on Crosswalk) All Movements

ID: 1165143, Location: 48.454313, -123.362489,

Site Code: TIN000734

[W] Cloverdale Ave

Total: 692



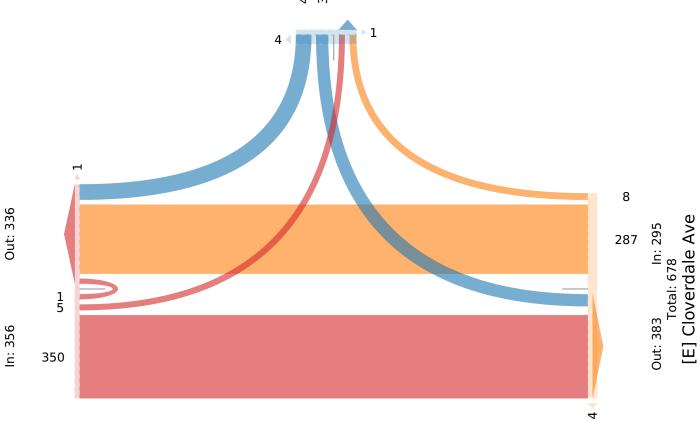
### McElhanney

Provided by: McElhanney Kamloops 970 McMaster Way, 310, Kamloops, BC, V2C 6K2, CA



Total: 94 In: 81 Out: 13







[S] Sidewalk Only

Tue Mar 5, 2024 PM Peak (3:45 PM - 4:45 PM) - Overall Peak Hour All Classes (Motorcycles, Lights, Single-Unit Trucks, Articulated Trucks, Buses, Pedestrians, Bicycles on Road, Bicycles on Crosswalk)

All Movements

ID: 1165143, Location: 48.454313, -123.362489,

Site Code: TIN000734



### McElhanney

Provided by: McElhanney Kamloops 970 McMaster Way, 310, Kamloops, BC, V2C 6K2, CA

Leg	Cloverd	ale Ave				Cloverda	le Ave				Sidewalk	Only	Savannal	ı Ave				
Direction	Eastbou	ınd				Westbou	nd				Northbou	nd	Southbou	ınd				
Time	L	T	U	App	Ped*	Т	R	U	Арр	Ped*	Арр	Ped*	L	R	U	App	Ped*	Int
2024-03-05 3:45PM	5	123	0	128	0	73	0	0	73	0	0	6	4	16	0	20	0	221
4:00PM	2	113	0	115	2	64	5	0	69	0	0	3	3	14	0	17	3	201
4:15PM	6	116	0	122	0	60	3	0	63	1	0	1	4	6	0	10	2	195
4:30PM	5	140	0	145	0	69	9	0	78	0	0	3	7	10	0	17	2	240
Total	18	492	0	510	2	266	17	0	283	1	0	13	18	46	0	64	7	857
% Approach	3.5%	96.5%	0%	-	-	94.0%	6.0%	0%	-	-	-	-	28.1%	71.9%	0%	-	-	-
% Total	2.1%	57.4%	0%	59.5%	-	31.0%	2.0%	0%	33.0%	-	0%	-	2.1%	5.4%	0%	7.5%	-	-
PHF	0.750	0.879	-	0.880	-	0.904	0.406	-	0.911	-	-	-	0.600	0.719	-	0.725	-	0.896
Motorcycles	0	1	0	1	-	0	0	0	0	-	0	-	0	0	0	0	-	1
% Motorcycles	0%	0.2%	0%	0.2%	-	0%	0%	0%	0%	-	-	-	0%	0%	0%	0%	-	0.1%
Lights	18	484	0	502	-	260	13	0	273	-	0	-	12	46	0	58	-	833
% Lights	100%	98.4%	0%	98.4%	-	97.7%	76.5%	0%	96.5%	-	-	-	66.7%	100%	0%	90.6%	-	97.2%
Single-Unit Trucks	0	3	0	3	-	3	0	0	3	-	0	-	0	0	0	0	-	6
% Single-Unit Trucks	0%	0.6%	0%	0.6%	-	1.1%	0%	0%	1.1%	-	-	-	0%	0%	0%	0%	-	0.7%
Articulated Trucks	0	0	0	0	-	0	0	0	0	-	0	-	0	0	0	0	-	0
% Articulated Trucks	0%	0%	0%	0%	-	0%	0%	0%	0%	-	-	-	0%	0%	0%	0%	-	0%
Buses	0	1	0	1	-	1	0	0	1	-	0	-	0	0	0	0	-	2
% Buses	0%	0.2%	0%	0.2%	-	0.4%	0%	0%	0.4%	-	-	-	0%	0%	0%	0%	-	0.2%
Bicycles on Road	0	3	0	3	-	2	4	0	6	-	0	-	6	0	0	6	-	15
% Bicycles on Road	0%	0.6%	0%	0.6%	-	0.8%	23.5%	0%	2.1%	-	-	-	33.3%	0%	0%	9.4%	-	1.8%
Pedestrians	-	-	-	-	2	-	-	-	-	1	-	13	-	-	-	-	6	
% Pedestrians	-	-	-	-	100%	-	-	-	-	100%	-	100%	-	-	-	-	85.7%	-
Bicycles on Crosswalk	-	-	-	-	0	-	-	-	-	0	-	0	-	-	-	-	1	
% Bicycles on Crosswalk	-	-	-	-	0%	-	-	-	-	0%	-	0%	-	-	-	-	14.3%	-

<sup>\*</sup>Pedestrians and Bicycles on Crosswalk. L: Left, R: Right, T: Thru, U: U-Turn

Tue Mar 5, 2024

PM Peak (3:45 PM - 4:45 PM) - Overall Peak Hour All Classes (Motorcycles, Lights, Single-Unit Trucks, Articulated Trucks, Buses, Pedestrians, Bicycles on Road, Bicycles on Crosswalk) All Movements

ID: 1165143, Location: 48.454313, -123.362489,

Site Code: TIN000734

[W] Cloverdale Ave

Total: 822 Out: 312

In: 510

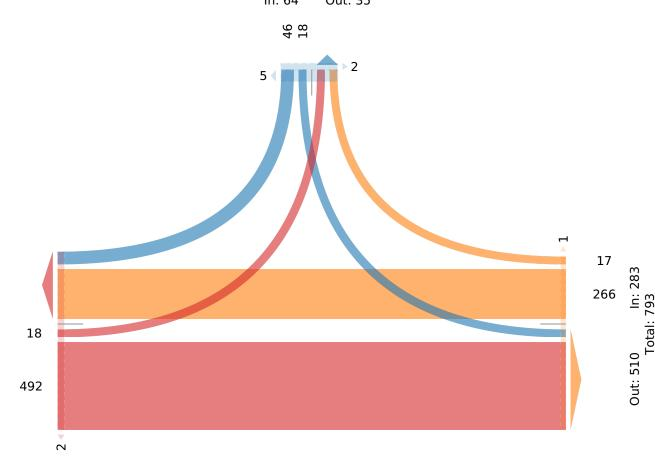


## McElhanney

Provided by: McElhanney Kamloops 970 McMaster Way, 310, Kamloops, BC, V2C 6K2, CA



Total: 99 In: 64 Out: 35





[S] Sidewalk Only